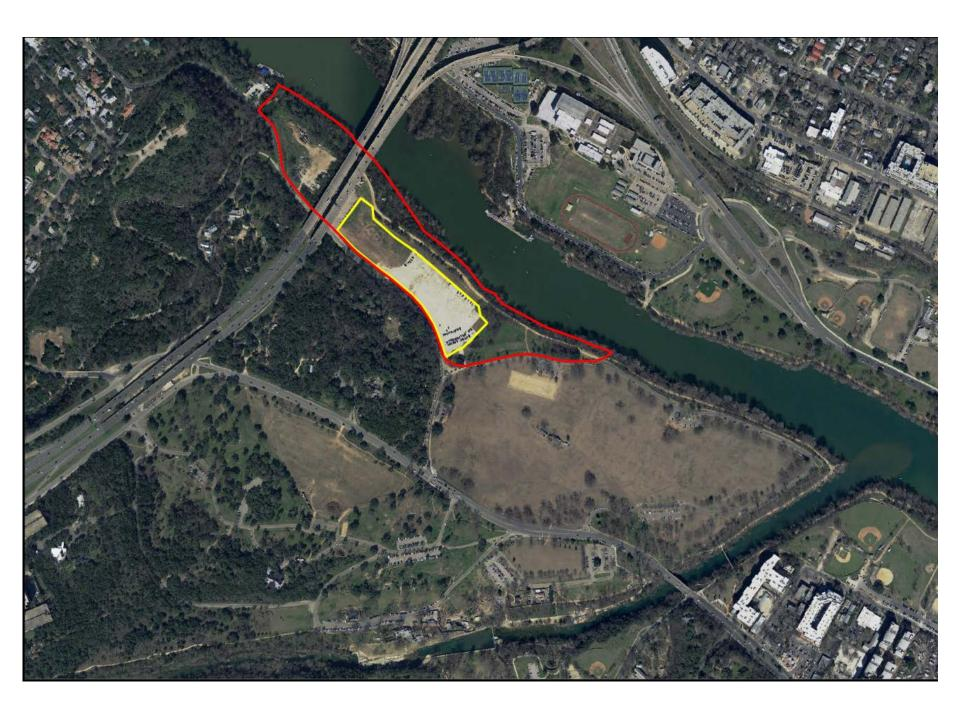
Butler Landfill

Chris Herrington
City of Austin Environmental Officer
512-974-2840, Chris.Herrington@austintexas.gov

Council Resolution 20180628-072

- Determine viability of proposed improvement plans to fortify the landfill cap and recommend terms for implementation of the improvements, including pilot solutions.
- Evaluate immediate options for parking outside the park and strategies for reducing traffic in Zilker with goal of piloting options by October 2018
- Make recommendations to establish a plan to permanently remove parking on the Polo Fields
- Provide report by March 2019



Landfill Protection

No erosion of cap

Positive drainage—no surface ponding

No penetration by trees

Landfill Operation (1948 – 1967)



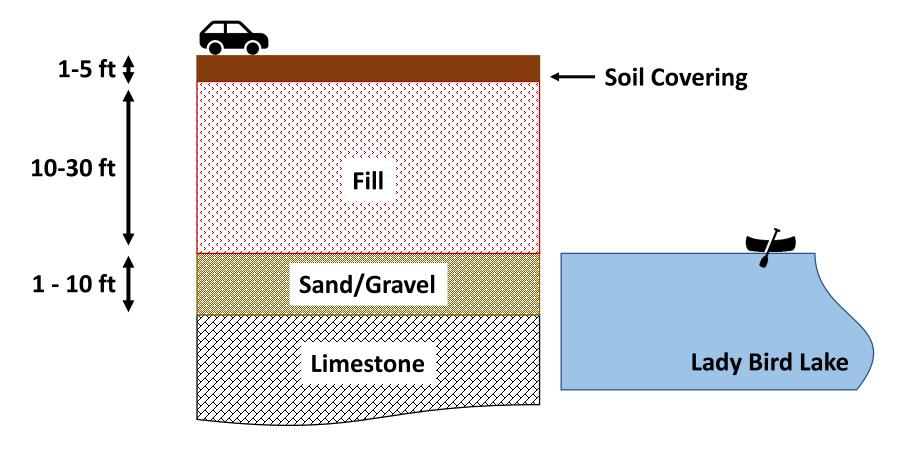
(Clark 1972)

Landfill Closed



(Clark 1972)

Generalized Landfill Profile



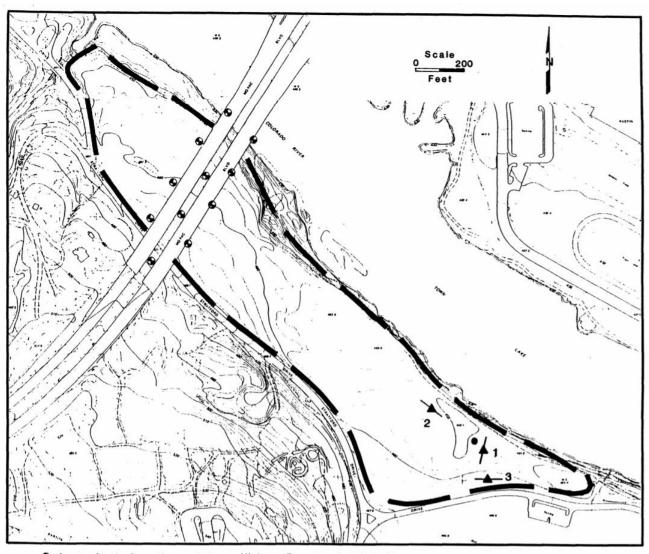
Not to Scale

MoPac Construction (1971)



(TexasFreeway.com)

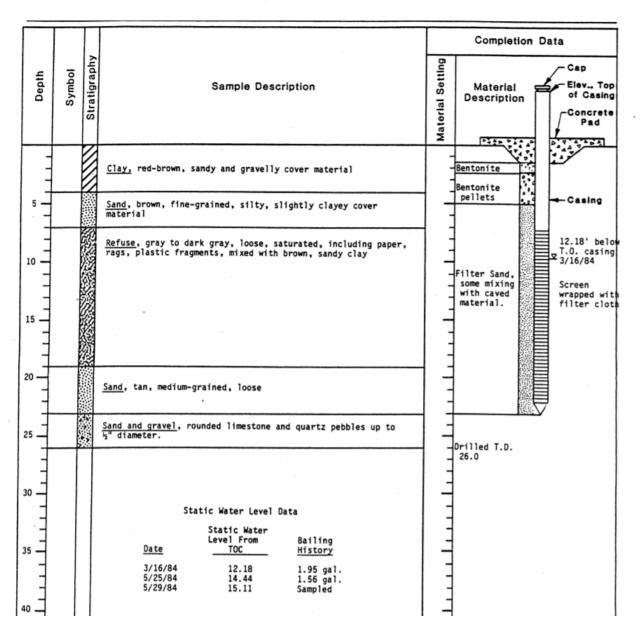
URM Assessment (1984)



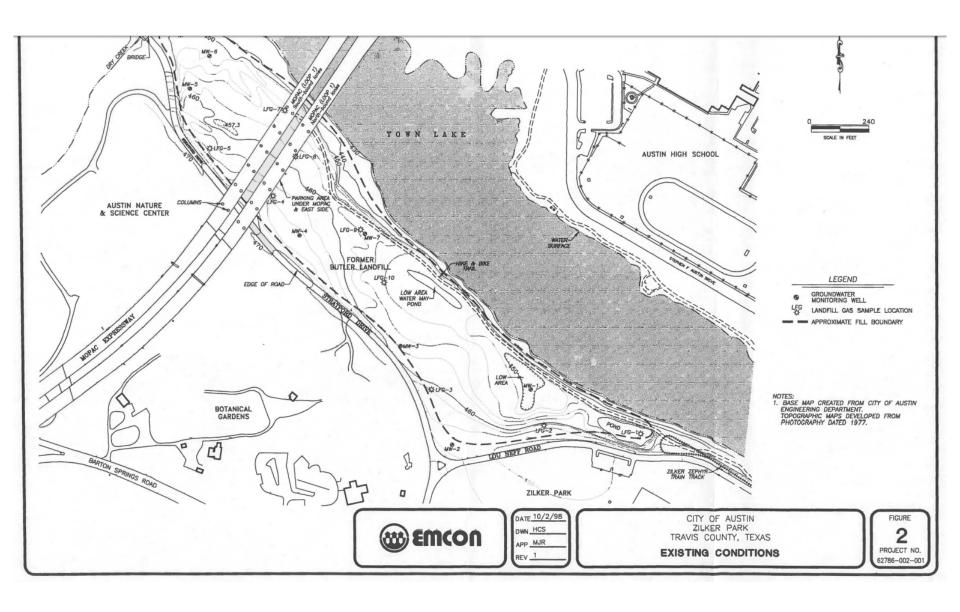
- Approximate Locations of Texas Highway Department Soil Borings
- Approximate Fill Boundary
 - Monitor Well Location
- -A Resistivity Sounding Station

Fig. 3. Location of Monitor Well, Butler Landfill

URM Assessment (1984)



EMCOM Assessment (1997-1998)



EMCOM Assessment (1997-1998)

- 2-5 ft clay loam at surface
- 40 feet to Edwards
- Groundwater at 10-34 feet
- Groundwater divide, mounding

- Multiple metals exceeded clean up standards
- Methane, carbon dioxide indicate active gas

Fill and Cover (2001-2003)





2002 2003

Geomatrix Assessment (2004)






Eanes Creek stabilization (2004-2009)



March 2016



January 2017



Interim Improvements (June 2018)





Phase 1 – Lot Improvements



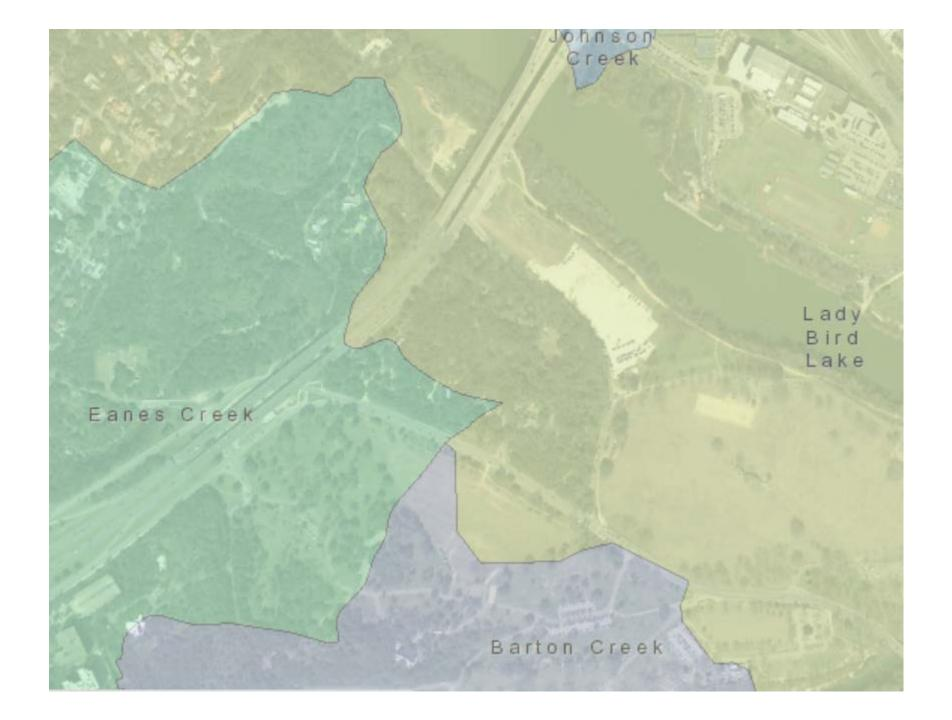
Phase 2 - Water Quality Control Structure


















Butler Landfill







Polo Fields





Council Resolution 20180628-072

- Determine viability of proposed improvement plans to fortify the landfill cap and recommend terms for implementation of the improvements, including pilot solutions.
- Evaluate immediate options for parking outside the park and strategies for reducing traffic in Zilker with goal of piloting options by October 2018
- Make recommendations to establish a plan to permanently remove parking on the Polo Fields
- Provide report by March 2019

Interim Improvements (June 2018)





Phase 1 – Lot Improvements



Phase 2 - Water Quality Control Structure





